# OVERVIEW FOR ZAMBÉZIA PROVINCE

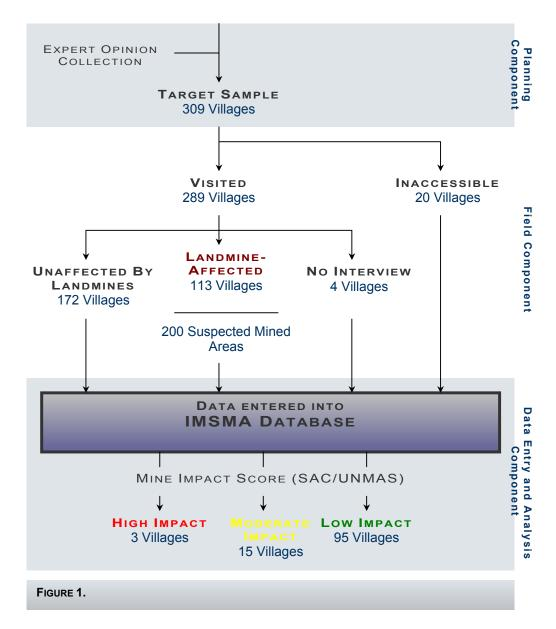


The term "village" as used herein has the same meaning as the term "community" used elsewhere.

Schematic of process.

## ZAMBÉZIA PROVINCE

2613 Total Villages



The Mozambique Landmine Impact Survey (MLIS) visited every District in Zambézia except Cidade de Quelimane and Inhassunge, which are considered by Mozambican authorities not to be landmine-affected, and Chinde, access to which is limited and baseline data for which are non-existent. Of the 289 villages visited, 113 identified themselves as landmine-affected, reporting 200 Suspected Mined Areas (SMAs). Four villages could not be found or were already visited under an alternate village name. Figure 1 provides an overview of the survey process: village selection; data collection; and data-entry into the Information Management System for Mine Action (IMSMA), out of which is generated the Mine Impact Score (Appendix I).

Expert Opinion Collection formed the basis for the selection of villages. Information from 23 Official Interviews, data from organizations active in the Province (HALO Trust, Handicap International) and from the National Demining Institute (DITERS Database) served as a basis for preparing a target list of 309 villages to be visited throughout the Province.

Village Survey Questionnaires were administered in every village found to be landmine-affected to a total of 946 Interviewees. The vast majority of Interviewees (73%) had occupations in agriculture, fishing and related activities, followed by manufacturing, mineral exploration/extraction and the service industry. All age groups were well represented. Thirty-one per cent of Interviewees were aged from 15 to 29 years, and 37% aged from 30 to 44 years. The remaining one-third was accounted for by Interviewees older than 44 years or of unknown age. Women participated in 44% of group interviews.

Provincial summary indicating number of CIDC village visits, population and reported Suspected Mined Areas and victims.

	Villa	ages	Population	Mined A	f SMAs         Years         Victims           11         0         1           10         3         10*           23         4         17		
				Victims in			
	Affected	Unaffected	Affected	Number	Last 2	Total	
District	Villages	Villages	Population	of SMAs	Years	Victims	
ALTO MOLOCUE	6	14	9,927	11	0	1	
GILE	7	14	11,118	10	3	10*	
GURUE	11	9	19,784	23	4	17	
ILE	8	15	17,283	17	0	32	
LUGELA	14	3	12,938	31	1	48	
MAGANJA DA COSTA	8	18	13,639	13	0	15	
MILANGE	11	16	19,224	25	1	36	
MOCUBA	9	8	16,040	17	0	31*	
MOPEIA	7	5	10,112	9	10	40	
MORRUMBALA	9	27	15,930	13	3	29	
NAMACURRA	6	1	9,370	9	1	12	
NAMARROI	7	9	8,893	8	0	18	
NICODALA	3	13	2,885	4	0	7	
PEBANE	7	20	4,384	10	0	4	
Total	113	172	171,527	200	23	300	

<sup>\*</sup> Minimum value: certain communities could not report the precise number of victims

TABLE 1.

Table 1 summarises the principal findings for Zambézia by District. A further breakdown by village in each District visited can be found at Appendix II.

Landmine-affected villages were identified in each District visited and were most numerous in the Districts of Lugela (14), Milange (11) and Gurue (11), all of which also reported the highest number of SMAs with 31, 25 and 23 respectively. Lugela District and Milange District also reported above-average numbers of total victims, while that for Gurue District was slightly below the District average. Several Districts, including Ile, Mopeia, and Morrumbala, that reported fewer landmine-affected villages nevertheless reported above-average numbers of total victims. Lugela, Milange, and Gurue Districts all reported landmine victims within the two years preceding the MLIS. Mopeia District, which had relatively few landmine-affected villages and SMAs, reported 40 victims, ten of them within the two years preceding

the MLIS, accounting for 43% of the total number of victims during that period. The potentially affected populations in the Districts of Lugela, Milange, Gurue and Mopeia accounted for 36% of the total potentially affected population.

## VICTIMS AND IMPACTS

#### **VICTIMS**

In total, 74 of 113 (65%) landmine-affected villages reported a total of at least 300 victims since the beginning of the Independence Struggle (two villages could not specify the number of victims). Victims from six villages, each with at least 10 reported victims, accounted for 106 of 297 (35%) of the total victim tally for the Province.

Twenty-three landmine victims were reported from eight villages during the two-year period preceding the MLIS, of whom six were killed and nine injured. Information on the type of wound was not available for the remaining victims. The village of Chimuara in Mopeia District reported ten victims during that period due to a single accident, but no information was available about the age, sex or activities of those victims. Additional information was available for 12 recent victims: nine (75%) were males of varying ages; eight were engaged in collecting food or water at the time of the accident; and three were engaged in farming activities.

#### IMPACTS ON RESOURCES AND INFRASTRUCTURE

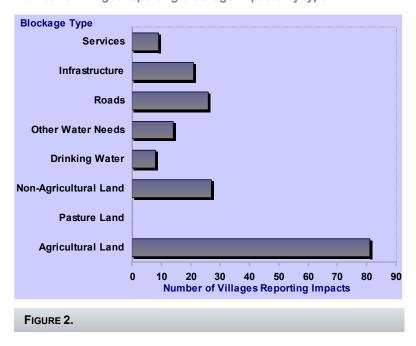
Figure 2 displays the number of villages in Zambézia with blocked access to roads, infrastructure (bridges, airstrips, railroads, and powerlines), services (educational, cultural, and health facilities) and a variety of resources (water, cropland, pastureland and non-agricultural land).

Blockage impacts on resources were reported as follows, in descending order of frequency: cropland (81 of 113 villages, or 72%); non-agricultural land (used for hunting, gathering fruit and medicinal plants, and collecting firewood and building materials; 27 of 113 villages, or 24%); and water for purposes other than drinking (14 of 113 villages or 12%). Eight (7%) villages reported blocked access to drinking water, and no villages reported blocked access to pasture.

Blockage to roads was reported by 26 of 113 villages (23%), followed by blockage to infrastructure points (19%) and services (8%).

Twenty villages (18%) reported seasonal variation in the severity of impacts: ten reported greater severity when the soil is burned and prepared for planting; five reported greater severity during harvest periods; and five reported greater severity during the rainy season. The vast majority of villages (93 of 113, or 82%) reported that there was no particular season during which landmines had a greater impact on their village.

Number of villages reporting blockage impacts by type



For 79 of 113 (70%) villages, more than one half Ωf Interviewees reported that they worry great deal about the presence of landmines, while for remainder of villages (30%), the majority of Interviewees worry a little or not at all. In total, 802 of 946 (85%)Interviewees reported that they worry about landmines in their village, of whom 596 (63%) reported that they worry a great deal. Overall, 729 of all Interviewees

(77%) reported that the presence of landmines changes their behaviour.

#### MINE IMPACT SCORE

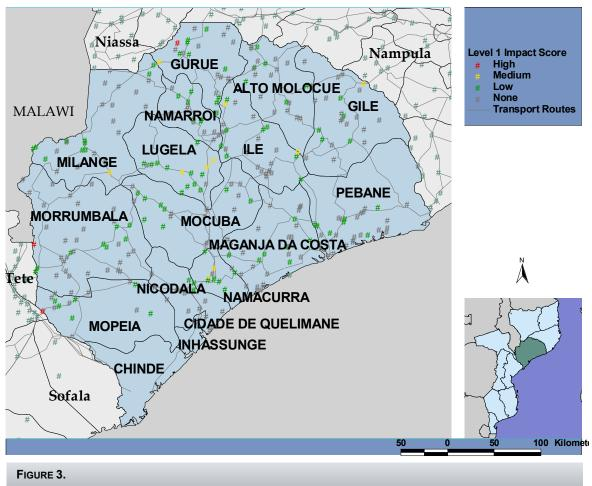
The Mine Impact Score developed by the Survey Action Centre and the United Nations Mine Action Service distils a number of important variables (presence of landmines/UXO, blockage impacts and recent victims) into a single index that permits comparisons among villages. The weights used by the CIDC to generate the scores can be found at Appendix I.

Except in the improbable event that large numbers of recent victims (victims reported within two-year period preceding the MLIS) are widespread, the Mine Impact Score assigns a large number of villages to the low-impact category. The need has therefore been expressed in Mozambique for a tool that would assist in establishing priorities among those low-impact villages. Some alternative indices are discussed in the national report.

Three villages in Zambézia fell into the high-impact category (Figure 3), two of them (Morrumbala and Mopeia) in the western portion of the Province, and one (Gurue) in the north. A total of 15 moderately impacted villages were identified, five of which were found in Lugela District. The aggregate population of the highly and moderately impacted villages totals over 34,000 persons. Low-impact villages, of which there were 95, were found to be dispersed throughout the Province.

Of the 113 landmine-affected villages, 37 (33%) identified the impacts as becoming more severe with time, while 25 (22%) reported the impacts as becoming less severe with time.

Map of Zambézia Districts illustrating the distribution of group interviews and their Mine Impact Score.

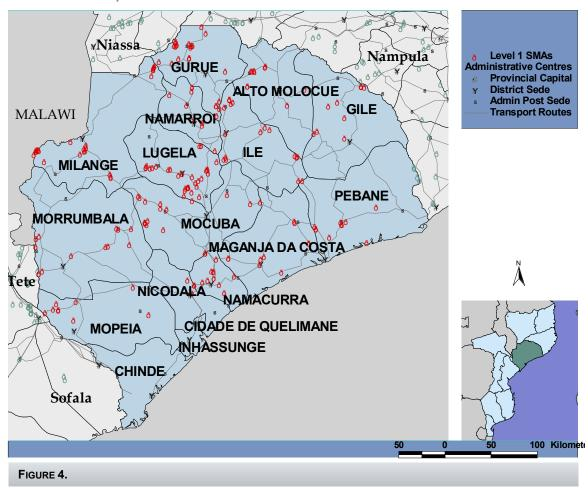


## MINE CONTAMINATION

#### DISTRIBUTION OF SUSPECTED MINED AREAS

Figure 4 illustrates that landmine contamination is generally concentrated along major transport routes in the central Districts of Lugela and Mocuba, and along the borders with Tete Province (Mopeia and Morrumbala Districts) and Niassa Province (Gurue District). SMAs also appear to be highly concentrated around the District capital of Namacurra.

Map of Zambézia Districts and administrative centres, illustrating the distribution of Suspected Mined Areas.



Of the 113 landmine-affected villages reported in Zambézia, 56% reported a single SMA and 36% reported two or three SMAs. Nine villages identified four, five or six SMAs.

Information on the year in which landmines were first laid and the year in which they were last laid was reported for 54% and 46% of SMAs respectively. The vast majority of SMAs were created between 1982 and 1989, accounting for 94% of SMAs. Reported mine-laying reached a peak in 1986 when mines in 21 SMAs were first laid. The landmines in 37% of SMAs were last laid between 1986 and 1988 and in 39% of SMAs in 1992, which was the last year in which landmines were reportedly laid.

#### TERRAIN AND TYPES OF ORDNANCE

SMAs were predominantly described as having a flat ground profile (68%). Mixed vegetation was reported as the most common vegetation cover, accounting for 49% of SMAs, followed by grasses accounting for 40% of SMAs.

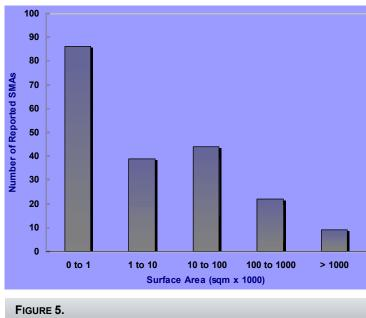
Most commonly, SMAs were classified as being proximate to trails (15%) and roads (10%). Thirty SMAs (15%) were classified as former military installations.

Most SMAs (147 of 200, or 74%) were reported to have no marking (signs or fences) that would indicate the area to be landmine-contaminated.

Of 113 landmine-affected villages, two (2%) reported harbouring unexploded ordnance (UXO), and an additional 11 (10%) reported harbouring both landmines and UXO. The remainder consisted solely of landmines.

#### SIZE AND DISTANCE OF SUSPECTED MINED AREAS





A vast range of SMA were reported, sizes from several reports of single UXOs to SMAs covering tens of square kilometers, the greatest being the village Calavete Milange in District. reporting SMA covering 45.9 km<sup>2</sup>. Figure 5 shows range of size estimates for the reported SMAs in Zambézia. Fortythree per cent of SMAs were reported to be less than or equal to 1000 m<sup>2</sup>, many of which are infrastructure mined points.

Eighty per cent (80%) of SMAs were reported to occur within 4 km of the

affected village and 95% were estimated to occur within 10 km. The most distant SMA was reported at a distance of 13.5 km from the affected village.

## CONCLUSION

The principal findings of the MLIS in Zambézia are as follows:

- The District of Lugela reported the most landmine-affected villages, SMAs, and victims. The Districts of Gurue and Milange followed, although Mopeia District reported more victims than either of those Districts;
- Over 170,000 persons out of a total of 2,445,940 live in villages harbouring landmines, with almost 300 reported victims, 23 of whom were reported within the two years preceding the MLIS;
- Three villages were considered highly impacted and 15 villages were considered to be moderately impacted based on the Mine Impact Score;
- Blocked access to cropland is the most commonly reported impact of landmines on villages (72%).

# APPENDIX I - MINE IMPACT SCORE WEIGHTS

Variable	Weight
Types of Ordnance	
Landmines	2*
Unexploded Ordnance (UXO)	1*
Blockage Impacts	
Rainfed cropland	2
Irrigated cropland	0
Fixed Pasture	2
Migratory pasture	0
Non-agricultural land	1
Drinking Water	2
Other water uses	1
Housing area was blocked	0
Roads	1
Other infrastructure	1
Victims	
Victims within last 24 months	2*

FIRACE MAI GICHSTSVANAE GEICHARNOOF BLEECHGARGED

Weightings Assigned to Variables in Calculation of the Village Mine Impact Scores

## APPENDIX II - VILLAGE VISITS

#### LANDMINE-FREE VILLAGES:

MOCUBA  GUJA  IMPOLIUA  MANGANHA  MARIHA  MATEUS  MEBUDONA  MUGUVA  NAMAQUITA  CARDOSO  MILONGUE  MURRIUA  NAMINGULO  PUNDUMA  MORRUMBALA  BORDOMA  CALULA  CARICO  CHOTAMA  CUAGIA  CUMBAPO  GIDA  INGOMUA  LAMPATA  MACHINDO  MANECA  MARTENE  MIRANDA  MUANDIUA  NAMAREMA  NAMBUI  NHAZAZA  NOFRE  P.NEDUMBUA  PISSO  POMBA  RAPOSO  SABE  SEMENTE  VUNGATINTA  ZAUARA  ZUNGUZA  PEBANE  ALTO MAGANHA  MAIAIA  MALEMA  MANAUANH/MARRAUANHA  MAREQUELE/MURREGUELE  MOALI  MOEBASE  MUCADA  MUJAIANE  MUTAGANE  MUTAGANE  MUTAGANE  MUTAGANE  MUTAGANE  MUTAGANE  MUTAGANE  NABIZE  NABIG  NABIZE  NABIG  NABICO  NOGONHA/NAGONHA  SANTA LAIL	District	Villages
MANGANHA MARIHA MATEUS MEBUDONA MUGUVA NAMAQUITA  MOPEIA  CARDOSO MILONGUE MURRIUA NAMINGULO PUNDUMA  MORRUMBALA  BORDOMA CALULA CARICO CHOTAMA CUAGIA CUMBAPO GIDA INGOMUA LAMPATA MACHINDO MANECA MARTENE MIRANDA MUANDIUA NAMAREMA NAMBUI NHAZAZA NOFRE P. NEDUMBUA PISSO POMBA RAPOSO SABE SEMENTE VUNGATINTA ZAUARA ZUNGUZA  PEBANE  ALTO MAGANHA MAIAIA MALEMA MANUANH/MARRAUANHA MAREQUELE/MURREGUELE MOALI MOEBASE MUCADA MUJAIANE MUTUSA NABIZ NABIZ NIBUGUNE NOGONHA/NAGONHA	MOCUBA	GUJA
MARIHA MATEUS MEBUDONA MUGUVA NAMAQUITA  MOPEIA  CARDOSO MILONGUE MURRIUA NAMINGULO PUNDUMA  BORDOMA CALULA CARICO CHOTAMA CUAGIA CUMBAPO GIDA INGOMUA LAMPATA MACHINDO MANECA MARTENE MIRANDA MUANDIUA NAMAREMA NAMBUI NHAZAZA NOFRE P.NEDUMBUA PISSO POMBA RAPOSO SABE SEMENTE VUNGATINTA ZAUARA ZUNGUZA  PEBANE  ALTO MAGANHA MAIAIA MALEMA MANAUANH/MARRAUANHA MAREQUELE/MURREGUELE MOALI MOEBASE MUCADA MUJAIANE MUTUSA NABE NABIA NABIZE NIBUGUNE NOGONHA/NAGONHA		IMPOLIUA
MATEUS MEBUDONA MUGUVA NAMAQUITA  CARDOSO MILONGUE MURRIUA NAMINGULO PUNDUMA  MORRUMBALA  BORDOMA CALULA CARICO CHOTAMA CUAGIA CUMBAPO GIDA INGOMUA LAMPATA MACHINDO MANECA MARTENE MIRANDA MUANDIUA NAMAREMA NAMBUI NHAZAZA NOFRE P.NEDUMBUA PISSO POMBA RAPOSO SABE SEMENTE VUNGATINTA ZAUARA ZUNGUZA  PEBANE  ALTO MAGANHA MAIAIA MALEMA MANAUANH/MARRAUANHA MAREQUELE/MURREGUELE MOALI MOEBASE MUCADA MUJAIANE MUTUSA NABE NABIA NABIANAUANH/MARRAUANHA MAREQUELE/MURREGUELE MOALI MOEBASE MUCADA MUJAIANE MUTUSA NABE NABIA NABIANAUAGA NABIZE NIBUGUNE NOGONHA/NAGONHA		MANGANHA
MEBUDONA MUGUVA NAMAQUITA  CARDOSO MILONGUE MURRIUA NAMINGULO PUNDUMA  MORRUMBALA  BORDOMA CALULA CARICO CHOTAMA CUAGIA CUMBAPO GIDA INGOMUA LAMPATA MACHINDO MANECA MARTENE MIRANDA MUANDIUA NAMAREMA NAMBUI NHAZAZA NOFRE P.NEDUMBUA PISSO POMBA RAPOSO SABE SEMENTE VUNGATINTA ZAUARA ZUNGUZA  PEBANE  ALTO MAGANHA MAIAIA MALEMA MANAUANH/MARRAUANHA MAREQUELE/MURREGUELE MOALI MOEBASE MUCADA MUJAIANE MUTUSA NABE NABIA NABIA NABIANAUAGA NABIZE NIBUGUNE NOGONHA/NAGONHA		MARIHA
MUGUVA NAMAQUITA  MOPEIA  CARDOSO MILONGUE MURRIUA NAMINGULO PUNDUMA  MORRUMBALA  BORDOMA CALULA CARICO CHOTAMA CUAGIA CUMBAPO GIDA INGOMUA LAMPATA MACHINDO MANECA MARTENE MIRANDA MUANDIUA NAMAREMA NAMBUI NHAZAZA NOFRE P.NEDUMBUA PISSO POMBA RAPOSO SABE SEMENTE VUNGATINTA ZAUARA ZUNGUZA  PEBANE  PEBANE  MICADA MUANDI MARRAUANHA MARAUANHA MAREQUELE/MURREGUELE MOALI MOEBASE MUCADA MUJAIANE MUTUSA NABE NABIA NABIA/NAUAGA NABIZE NIBUGUNE NOGONHA/NAGONHA		MATEUS
NAMAQUITA  MOPEIA  CARDOSO MILONGUE MURRIUA NAMINGULO PUNDUMA  MORRUMBALA  BORDOMA CALULA CARICO CHOTAMA CUAGIA CUMBAPO GIDA INGOMUA LAMPATA MACHINDO MANECA MARTENE MIRANDA MUANDIUA NAMAREMA NAMBUI NHAZAZA NOFRE P.NEDUMBUA PISSO POMBA RAPOSO SABE SEMENTE VUNGATINTA ZAUARA ZUNGUZA  PEBANE  PEBANE  ALTO MAGANHA MAIAIA MALEMA MANAUANH/MARRAUANHA MAREQUELE/MURREGUELE MOALI MOEBASE MUCADA MUJAIANE MUTISA NABE NABIA NABIA/NAUAGA NABIZE NIBUGUNE NOGONHA/NAGONHA		MEBUDONA
MOPEIA  CARDOSO MILONGUE MURRIUA NAMINGULO PUNDUMA  MORRUMBALA  BORDOMA CALULA CARICO CHOTAMA CUAGIA CUMBAPO GIDA INGOMUA LAMPATA MACHINDO MANECA MARTENE MIRANDA MUANDIUA NAMAREMA NAMBUI NHAZAZA NOFRE P.NEDUMBUA PISSO POMBA RAPOSO SABE SEMENTE VUNGATINTA ZAUARA ZUNGUZA  PEBANE  PEBANE  ALTO MAGANHA MAIAIA MALEMA MANAUANH/MARRAUANHA MAREQUELE/MURREGUELE MOALI MOEBASE MUCADA MUJAIANE MUTISA NABE NABIA NABIA/NAUAGA NABIZE NIBUGUNE NOGONHA/NAGONHA		MUGUVA
MOPEIA  CARDOSO MILONGUE MURRIUA NAMINGULO PUNDUMA  MORRUMBALA  BORDOMA CALULA CARICO CHOTAMA CUAGIA CUMBAPO GIDA INGOMUA LAMPATA MACHINDO MANECA MARTENE MIRANDA MUANDIUA NAMAREMA NAMBUI NHAZAZA NOFRE P.NEDUMBUA PISSO POMBA RAPOSO SABE SEMENTE VUNGATINTA ZAUARA ZUNGUZA  PEBANE  PEBANE  ALTO MAGANHA MAIAIA MALEMA MANAUANH/MARRAUANHA MAREQUELE/MURREGUELE MOALI MOEBASE MUCADA MUJAIANE MUTISA NABE NABIA NABIA/NAUAGA NABIZE NIBUGUNE NOGONHA/NAGONHA		NAMAQUITA
MILONGUE MURRIUA NAMINGULO PUNDUMA  MORRUMBALA  BORDOMA CALULA CARICO CHOTAMA CUAGIA CUMBAPO GIDA INGOMUA LAMPATA MACHINDO MANECA MARTENE MIRANDA MUANDIUA NAMAREMA NAMBUI NHAZAZA NOFRE P.NEDUMBUA PISSO POMBA RAPOSO SABE SEMENTE VUNGATINTA ZAUARA ZUNGUZA  PEBANE  PEBANE  ALTO MAGANHA MAIAIA MALEMA MANAUANH/MARRAUANHA MAREQUELE/MURREGUELE MOALI MOEBASE MUCADA MUJAIANE MURIRIA MUTAGANE MUTUSA NABIE NABIA NABIA/NAUAGA NABIZE NIBUGUNE NOGONHA/NAGONHA	MOPEIA	
MURRIUA NAMINGULO PUNDUMA  MORRUMBALA  BORDOMA CALULA CARICO CHOTAMA CUAGIA CUMBAPO GIDA INGOMUA LAMPATA MACHINDO MANECA MARTENE MIRANDA MUANDIUA NAMAREMA NAMBUI NIHAZAZA NOFRE P.NEDUMBUA PISSO POMBA RAPOSO SABE SEMENTE VUNGATINTA ZAUARA ZUNGUZA  PEBANE  PEBANE  ALTO MAGANHA MANAUANH/MARRAUANHA MAREQUELE/MURREGUELE MOALI MOEBASE MUCADA MUJAIANE MUTISA NABE NABIA NABIA/NAUAGA NABIZE NIBUGUNE NOGONHA/NAGONHA		
NAMINGULO PUNDUMA  MORRUMBALA  BORDOMA CALULA CARICO CHOTAMA CUAGIA CUMBAPO GIDA INGOMUA LAMPATA MACHINDO MANECA MARTENE MIRANDA MUANDIUA NAMAREMA NAMBUI NIHAZAZA NOFRE P.NEDUMBUA PISSO POMBA RAPOSO SABE SEMENTE VUNGATINTA ZAUARA ZUNGUZA  PEBANE  PEBANE  ALTO MAGANHA MANAUANH/MARRAUANHA MAREQUELE/MURREGUELE MOALI MOEBASE MUCADA MUJAIANE MUTISA NABE NABIA NABIA NABIA NABIA NABIA NABIA NABIZE NIBUGUNE NOGONHA/NAGONHA		
PUNDUMA  MORRUMBALA  BORDOMA CALULA CARICO CHOTAMA CUAGIA CUMBAPO GIDA INGOMUA LAMPATA MACHINDO MANECA MARTENE MIRANDA MUANDIUA NAMAREMA NAMBUI NHAZAZA NOFRE P.NEDUMBUA PISSO POMBA RAPOSO SABE SEMENTE VUNGATINTA ZAUARA ZUNGUZA  ALTO MAGANHA MAIAIA MALEMA MANAUANH/MARRAUANHA MAREQUELE/MURREGUELE MOALI MOEBASE MUCADA MUJAIANE MUTUSA NABE NABIA NABIA/NAUAGA NABIZE NIBUGUNE NOGONHA/NAGONHA		
MORRUMBALA  CALULA CARICO CHOTAMA CUAGIA CUMBAPO GIDA INGOMUA LAMPATA MACHINDO MANECA MARTENE MIRANDA MUANDIUA NAMAREMA NAMBUI NHAZAZA NOFRE P.NEDUMBUA PISSO POMBA RAPOSO SABE SEMENTE VUNGATINTA ZAUARA ZUNGUZA  ALTO MAGANHA MAIAIA MALEMA MANAUANH/MARRAUANHA MAREQUELE/MURREGUELE MOALI MOEBASE MUCADA MUJAIANE MUTUSA NABE NABIA NABIZE NIBUGUNE NOGONHA/NAGONHA		PUNDUMA
CALULA CARICO CHOTAMA CUAGIA CUMBAPO GIDA INGOMUA LAMPATA MACHINDO MANECA MARTENE MIRANDA MUANDIUA NAMAREMA NAMBUI NHAZAZA NOFRE P.NEDUMBUA PISSO POMBA RAPOSO SABE SEMENTE VUNGATINTA ZAUARA ZUNGUZA  PEBANE  PEBANE  ALTO MAGANHA MANAUANH/MARRAUANHA MAREQUELE/MURREGUELE MOALI MOEBASE MUCADA MUJAIANE MUTISA NABE NABIA NABIA/NAUAGA NABIZE NIBUGUNE NOGONHA/NAGONHA	MORRUMBALA	
CARICO CHOTAMA CUAGIA CUMBAPO GIDA INGOMUA LAMPATA MACHINDO MANECA MARTENE MIRANDA MUANDIUA NAMAREMA NAMBUI NHAZAZA NOFRE P. NEDUMBUA PISSO POMBA RAPOSO SABE SEMENTE VUNGATINTA ZAUARA ZUNGUZA  PEBANE  PEBANE  ALTO MAGANHA MAIAIA MALEMA MANAUANH/MARRAUANHA MAREQUELE/MURREGUELE MOALI MOEBASE MUCADA MUJAIANE MURIRIA MUTAGANE MUTUSA NABIE NABIA NABIA/NAUAGA NABIZE NIBUGUNE NOGONHA/NAGONHA		
CHOTAMA CUAGIA CUMBAPO GIDA INGOMUA LAMPATA MACHINDO MANECA MARTENE MIRANDA MUANDIUA NAMAREMA NAMBUI NHAZAZA NOFRE P.NEDUMBUA PISSO POMBA RAPOSO SABE SEMENTE VUNGATINTA ZAUARA ZUNGUZA  PEBANE  PEBANE  ALTO MAGANHA MAIAIA MALEMA MANAUANH/MARRAUANHA MAREQUELE/MURREGUELE MOALI MOEBASE MUCADA MUJAIANE MUTISA NABE NABIA NABIA/NAUAGA NABIZE NIBUGUNE NOGONHA/NAGONHA		
CUAGIA CUMBAPO GIDA INGOMUA LAMPATA MACHINDO MANECA MARTENE MIRANDA MUANDIUA NAMAREMA NAMBUI NIHAZAZA NOFRE P.NEDUMBUA PISSO POMBA RAPOSO SABE SEMENTE VUNGATINTA ZAUARA ZUNGUZA  PEBANE  PEBANE  ALTO MAGANHA MANAUANH/MARRAUANHA MAREQUELE/MURREGUELE MOALI MOEBASE MUCADA MUJAIANE MUTISA NABE NABIA NABIA NABIA/NAUAGA NABIZE NIBUGUNE NOGONHA/NAGONHA		
CUMBAPO GIDA INGOMUA LAMPATA MACHINDO MANECA MARTENE MIRANDA MUANDIUA NAMAREMA NAMBUI NHAZAZA NOFRE P.NEDUMBUA PISSO POMBA RAPOSO SABE SEMENTE VUNGATINTA ZAUARA ZUNGUZA  ALTO MAGANHA MAIAIA MALEMA MANAUANH/MARRAUANHA MAREQUELE/MURREGUELE MOALI MOEBASE MUCADA MUJAIANE MUTUSA NABE NABIA NABIA/NAUAGA NABIZE NIBUGUNE NOGONHA/NAGONHA		
GIDA INGOMUA LAMPATA MACHINDO MANECA MARTENE MIRANDA MUANDIUA NAMAREMA NAMBUI NHAZAZA NOFRE P.NEDUMBUA PISSO POMBA RAPOSO SABE SEMENTE VUNGATINTA ZAUARA ZUNGUZA ALTO MAGANHA MAIAIA MALEMA MANAUANH/MARRAUANHA MAREQUELE/MURREGUELE MOALI MOEBASE MUCADA MUJAIANE MUTUSA NABE NABIA NABIA/NAUAGA NABIZE NIBUGUNE NOGONHA/NAGONHA		
INGOMUA LAMPATA MACHINDO MANECA MARTENE MIRANDA MUANDIUA NAMAREMA NAMBUI NHAZAZA NOFRE P.NEDUMBUA PISSO POMBA RAPOSO SABE SEMENTE VUNGATINTA ZAUARA ZUNGUZA ALTO MAGANHA MAIAIA MALEMA MANAUANH/MARRAUANHA MAREQUELE/MURREGUELE MOALI MOEBASE MUCADA MUJAIANE MUTUSA NABE NABIA NABIA/NAUAGA NABIZE NIBUGUNE NOGONHA/NAGONHA		
LAMPATA MACHINDO MANECA MARTENE MIRANDA MUANDIUA NAMAREMA NAMBUI NHAZAZA NOFRE P.NEDUMBUA PISSO POMBA RAPOSO SABE SEMENTE VUNGATINTA ZAUARA ZUNGUZA  ALTO MAGANHA MAIAIA MALEMA MANAUANH/MARRAUANHA MAREQUELE/MURREGUELE MOALI MOEBASE MUCADA MUJAIANE MUTISA NABE NABIA NABIA/NAUAGA NABIZE NIBUGUNE NOGONHA/NAGONHA		
MACHINDO MANECA MARTENE MIRANDA MUANDIUA NAMAREMA NAMBUI NHAZAZA NOFRE P. NEDUMBUA PISSO POMBA RAPOSO SABE SEMENTE VUNGATINTA ZAUARA ZUNGUZA  PEBANE  ALTO MAGANHA MAIAIA MALEMA MANAUANH/MARRAUANHA MAREQUELE/MURREGUELE MOALI MOEBASE MUCADA MUJAIANE MURIRIA MUTAGANE MUTUSA NABIE NABIA NABIA/NAUAGA NABIZE NIBUGUNE NOGONHA/NAGONHA		
MANECA MARTENE MIRANDA MUANDIUA NAMAREMA NAMBUI NIHAZAZA NOFRE P.NEDUMBUA PISSO POMBA RAPOSO SABE SEMENTE VUNGATINTA ZAUARA ZUNGUZA  PEBANE  ALTO MAGANHA MAIAIA MALEMA MANAUANH/MARRAUANHA MAREQUELE/MURREGUELE MOALI MOEBASE MUCADA MUJAIANE MUTAGANE MUTAGANE MUTUSA NABE NABIA NABIA/NAUAGA NABIZE NIBUGUNE NOGONHA/NAGONHA		
MARTENE MIRANDA MUANDIUA NAMAREMA NAMBUI NHAZAZA NOFRE P.NEDUMBUA PISSO POMBA RAPOSO SABE SEMENTE VUNGATINTA ZAUARA ZUNGUZA  PEBANE  ALTO MAGANHA MAIAIA MALEMA MANAUANH/MARRAUANHA MAREQUELE/MURREGUELE MOALI MOEBASE MUCADA MUJAIANE MUTUSA NABE NABIA NABIA/NAUAGA NABIZE NIBUGUNE NOGONHA/NAGONHA		
MIRANDA MUANDIUA NAMAREMA NAMBUI NHAZAZA NOFRE P.NEDUMBUA PISSO POMBA RAPOSO SABE SEMENTE VUNGATINTA ZAUARA ZUNGUZA  PEBANE  ALTO MAGANHA MAIAIA MALEMA MANAUANH/MARRAUANHA MAREQUELE/MURREGUELE MOALI MOEBASE MUCADA MUJAIANE MURIRIA MUTAGANE MUTUSA NABE NABIA NABIA/NAUAGA NABIZE NIBUGUNE NOGONHA/NAGONHA		
MUANDIUA NAMAREMA NAMBUI NHAZAZA NOFRE P.NEDUMBUA PISSO POMBA RAPOSO SABE SEMENTE VUNGATINTA ZAUARA ZUNGUZA  PEBANE  ALTO MAGANHA MAIAIA MALEMA MANAUANH/MARRAUANHA MAREQUELE/MURREGUELE MOALI MOEBASE MUCADA MUJAIANE MUTUSA NABE NABIA NABIA/NAUAGA NABIZE NIBUGUNE NOGONHA/NAGONHA		
NAMAREMA NAMBUI NHAZAZA NOFRE P.NEDUMBUA PISSO POMBA RAPOSO SABE SEMENTE VUNGATINTA ZAUARA ZUNGUZA  ALTO MAGANHA MAIAIA MALEMA MANAUANH/MARRAUANHA MAREQUELE/MURREGUELE MOALI MOEBASE MUCADA MUJAIANE MUTISA NABE NABIA NABIA/NAUAGA NABIZE NIBUGUNE NOGONHA/NAGONHA		
NAMBUI NHAZAZA NOFRE P.NEDUMBUA PISSO POMBA RAPOSO SABE SEMENTE VUNGATINTA ZAUARA ZUNGUZA  PEBANE  ALTO MAGANHA MAIAIA MALEMA MANAUANH/MARRAUANHA MAREQUELE/MURREGUELE MOALI MOEBASE MUCADA MUJAIANE MUTISA NABIE NABIA NABIA/NAUAGA NABIZE NIBUGUNE NOGONHA/NAGONHA		
NHAZAZA NOFRE P. NEDUMBUA PISSO POMBA RAPOSO SABE SEMENTE VUNGATINTA ZAUARA ZUNGUZA  PEBANE  ALTO MAGANHA MAIAIA MALEMA MANAUANH/MARRAUANHA MAREQUELE/MURREGUELE MOALI MOEBASE MUCADA MUJAIANE MURIRIA MUTAGANE MUTUSA NABE NABIA NABIA/NAUAGA NABIZE NIBUGUNE NOGONHA/NAGONHA		
NOFRE P.NEDUMBUA PISSO POMBA RAPOSO SABE SEMENTE VUNGATINTA ZAUARA ZUNGUZA  PEBANE  ALTO MAGANHA MAIAIA MALEMA MANAUANH/MARRAUANHA MAREQUELE/MURREGUELE MOALI MOEBASE MUCADA MUJAIANE MUTISA NABIE NABIA NABIA/NAUAGA NABIZE NIBUGUNE NOGONHA/NAGONHA		
P.NEDUMBUA PISSO POMBA RAPOSO SABE SEMENTE VUNGATINTA ZAUARA ZUNGUZA  PEBANE  ALTO MAGANHA MAIAIA MALEMA MANAUANH/MARRAUANHA MAREQUELE/MURREGUELE MOALI MOEBASE MUCADA MUJAIANE MURIRIA MUTAGANE MUTUSA NABIE NABIA NABIA/NAUAGA NABIZE NIBUGUNE NOGONHA/NAGONHA		
PISSO POMBA RAPOSO SABE SEMENTE VUNGATINTA ZAUARA ZUNGUZA  PEBANE  ALTO MAGANHA MAIAIA MALEMA MANAUANH/MARRAUANHA MAREQUELE/MURREGUELE MOALI MOEBASE MUCADA MUJAIANE MURIRIA MUTAGANE MUTUSA NABE NABIA NABIA/NAUAGA NABIZE NIBUGUNE NOGONHA/NAGONHA		
POMBA RAPOSO SABE SEMENTE VUNGATINTA ZAUARA ZUNGUZA  PEBANE  ALTO MAGANHA MAIAIA MALEMA MANAUANH/MARRAUANHA MAREQUELE/MURREGUELE MOALI MOEBASE MUCADA MUJAIANE MURIRIA MUTAGANE MUTUSA NABE NABIA NABIA/NAUAGA NABIZE NIBUGUNE NOGONHA/NAGONHA		
RAPOSO SABE SEMENTE VUNGATINTA ZAUARA ZUNGUZA  PEBANE  ALTO MAGANHA MAIAIA MALEMA MANAUANH/MARRAUANHA MAREQUELE/MURREGUELE MOALI MOEBASE MUCADA MUJAIANE MURIRIA MUTAGANE MUTUSA NABE NABIA NABIA/NAUAGA NABIZE NIBUGUNE NOGONHA/NAGONHA		
SABE SEMENTE VUNGATINTA ZAUARA ZUNGUZA  PEBANE  ALTO MAGANHA MAIAIA MALEMA MANAUANH/MARRAUANHA MAREQUELE/MURREGUELE MOALI MOEBASE MUCADA MUJAIANE MUTISA MUTAGANE MUTUSA NABE NABIA NABIA/NAUAGA NABIZE NIBUGUNE NOGONHA/NAGONHA		
SEMENTE VUNGATINTA ZAUARA ZUNGUZA  PEBANE  ALTO MAGANHA MAIAIA MALEMA MANAUANH/MARRAUANHA MAREQUELE/MURREGUELE MOALI MOEBASE MUCADA MUJAIANE MURIRIA MUTAGANE MUTUSA NABE NABIA NABIA/NAUAGA NABIZE NIBUGUNE NOGONHA/NAGONHA		
VUNGATINTA ZAUARA ZUNGUZA  PEBANE  ALTO MAGANHA MAIAIA MALEMA MANAUANH/MARRAUANHA MAREQUELE/MURREGUELE MOALI MOEBASE MUCADA MUJAIANE MURIRIA MUTAGANE MUTUSA NABIE NABIA NABIA/NAUAGA NABIZE NIBUGUNE NOGONHA/NAGONHA		
ZAUARA ZUNGUZA  PEBANE  ALTO MAGANHA MAIAIA  MALEMA  MANAUANH/MARRAUANHA  MAREQUELE/MURREGUELE  MOALI  MOEBASE  MUCADA  MUJAIANE  MURIRIA  MUTAGANE  MUTUSA  NABIE  NABIA  NABIA/NAUAGA  NABIZE  NIBUGUNE  NOGONHA/NAGONHA		
ZUNGUZA  PEBANE  ALTO MAGANHA  MAIAIA  MALEMA  MANAUANH/MARRAUANHA  MAREQUELE/MURREGUELE  MOALI  MOEBASE  MUCADA  MUJAIANE  MURIRIA  MUTAGANE  MUTUSA  NABIE  NABIA  NABIA/NAUAGA  NABIZE  NIBUGUNE  NOGONHA/NAGONHA		
PEBANE  ALTO MAGANHA  MAIAIA  MALEMA  MANAUANH/MARRAUANHA  MAREQUELE/MURREGUELE  MOALI  MOEBASE  MUCADA  MUJAIANE  MURIRIA  MUTAGANE  MUTUSA  NABE  NABIA  NABIA/NAUAGA  NABIZE  NIBUGUNE  NOGONHA/NAGONHA		
MAIAIA MALEMA MANAUANH/MARRAUANHA MAREQUELE/MURREGUELE MOALI MOEBASE MUCADA MUJAIANE MURIRIA MUTAGANE MUTUSA NABE NABIA NABIA/NAUAGA NABIZE NIBUGUNE NOGONHA/NAGONHA	DEDANE	
MALEMA MANAUANH/MARRAUANHA MAREQUELE/MURREGUELE MOALI MOEBASE MUCADA MUJAIANE MURIRIA MUTAGANE MUTUSA NABE NABIA NABIA/NAUAGA NABIZE NIBUGUNE NOGONHA/NAGONHA	PEDANE	
MANAUANH/MARRAUANHA MAREQUELE/MURREGUELE MOALI MOEBASE MUCADA MUJAIANE MURIRIA MUTAGANE MUTUSA NABE NABIA NABIA/NAUAGA NABIZE NIBUGUNE NOGONHA/NAGONHA		
MAREQUELE/MURREGUELE MOALI MOEBASE MUCADA MUJAIANE MURIRIA MUTAGANE MUTUSA NABE NABIA NABIA/NAUAGA NABIZE NIBUGUNE NOGONHA/NAGONHA		
MOALI MOEBASE MUCADA MUJAIANE MURIRIA MUTAGANE MUTUSA NABIA NABIA NABIA NABIAVNAUAGA NABIZE NIBUGUNE NOGONHANAGONHA		
MOEBASE MUCADA MUJAIANE MURIRIA MUTAGANE MUTUSA NABIE NABIA NABIA/NAUAGA NABIZE NIBUGUNE NOGONHANAGONHA		
MUCADA MUJAIANE MURIRIA MUTAGANE MUTUSA NABE NABIA NABIA/NAUAGA NABIZE NIBUGUNE NOGONHANAGONHA		
MUJAIANE MURIRIA MUTAGANE MUTUSA NABE NABIA NABIA/NAUAGA NABIZE NIBUGUNE NOGONHA/NAGONHA		
MURIRIA MUTAGANE MUTUSA NABE NABIA NABIA/NAUAGA NABIZE NIBUGUNE NOGONHA/NAGONHA		
MUTAGANE MUTUSA NABE NABIA NABIA/NAUAGA NABIZE NIBUGUNE NOGONHANAGONHA		
MUTUSA NABE NABIA NABIA/NAUAGA NABIZE NIBUGUNE NOGONHANAGONHA		
NABE NABIA NABIA/NAUAGA NABIZE NIBUGUNE NOGONHA/NAGONHA		
NABIA NABIA/NAUAGA NABIZE NIBUGUNE NOGONHA/NAGONHA		
NABIA/NAUAGA NABIZE NIBUGUNE NOGONHA/NAGONHA		
NABIZE NIBUGUNE NOGONHANAGONHA		
NIBUGUNE NOGONHA/NAGONHA		
NOGONHA/NAGONHA		
SANTA LAIL		
		SANTA LAIL

District	Villages
ALTO MOLOCUE	CHAPALA
	CONANE
	ECOLE
	HERCULANO
	JULIAO
	METUTA
	MOHIUA
	MUANTAUA
	MUHIRRO
	MUNAVILIVA
	MURICO
	MUTALA
	NAMACALA
	NAMUCOMA
GILE	ILUTE
	INTORO
	KHATXELA
	MAMARROCANE
	MARECA
	MUHANO
	MURIAMULI
	MUTXORA
	NAGONHA
	NAMIGONHA
	NAMURRA/NEGOVE
	NAQUISSUPA
	NICACALE
	PURY
MILANGE	BELUA
	CAPINDO
	IMPOLIWA
	LIGUDURO
	MBEDIUA
	MISIASSE
	MUGULIWA
	NAMALUMBE
	NAMBRUMA
	NANHENDE
	NEHIA
	PINDULA
	SUDE "1"
	TEBO
	ZALIMBA
	ZULUMBA
NICODALA	BORROMA
	ELUGA
	ILALANE II
	LICUARI
	MARUTANE
	MOLA
	MUCOCORA 2°
	MUNDIMO
	NAMBILANE
	NANTA
	NUCELO-NOVO
	PALANE
	SUMINE

District	Villages
ILE	1º BAIRR0
	MALALEIA
	MANLA
	MATACALA
	MUHA
	MUILANASSI
	MULEVALA
	MUNONA
	NAMANDA
	NAMIGONHA
	NAMURO
	NIGULA
	NIVILA
	SEMELA
	TESSIUA
LUGELA	MACUSE
	NAMADOE
	NANDOGO
MAGANJA DA COSTA	ILIMA
	MACUDANE
	MANEIA
	MAPIRA
	MAPUTI
	MISSAL
	MOROLA
	MUCARRUA
	MUDARIUA
	MUNDULAI
	MURRAMELA
	MURROGUIUA/BICICLETA
	MUSSAIA
	NABALANE
	NAMITAGA
	NAMUTETE
	NHAFUBA
	TAPATA
GURUE	GOMOLE
	IMPIRA
	INCIZE
	MANLE
	MEPUAGIUA
	METOVOLA
	MUALA
	MUCOPOA
NAMACURRA	NATOTA MRUESSACOLE
NAMACURRA NAMARROI	MPUESSAGOLE CURIPE
NAMARKUI	ERAMUA
	INLUGO
	MADIA MALEHI
	MUSSISSI
	MUTUELA
	NAMIGONHANE
	SAMORA MACHEL
	SAMORA WACHEL

### LANDMINE-AFFECTED VILLAGES:

			Village	Number of	Total		Mine Impact
District	Admin Post	Village	Population	SMAs	Victims	Victims	Score
ALTO MO	N OCHE						
ALTO MIC							
	NAUELA			_	_	_	
		MUGEMA	1623	2	0	0	Low
		HAUELA	2086	4	0	0	Low
		COLOLO	2292	2	1	0	Low
		CAVALA	2615	1	0	0	Low
	SEDE						
		MUGIUA	788	1	0	0	Low
		NOVAVANA	523	1	0	0	Low
GILE							
GILE							
	ALTO LIGON						
		INTXOTXA	710	1	0	0	Low
		REUA	2090	2	1	0	Low
		CAVARO	1688	3	5	0	Medium
	GILE						
		GILE	1689	1	1	0	Low
		QUIRULE	1060	1	N/A	3	Medium
		UAPE SEDE	2254	1	0	0	Low
		NAPACALA	1627	1	0	0	Low
GURUE							
	GURUE						
		LIOMA SEDE	4172	1	0	0	Low
		MUSSACULA	988	4	1	0	Low
		NIVAVA	2122	2	0	0	Low
		VAIA	2686	1	2	0	Low
		UACUA MOQUITA	2082 749	2 6	3 3	0 3	Low
		TETETE	1749 1743	2	3 1	3 1	High Medium
	LIOMA	ILILIL	1743	2	_		Wediam
		CURARE	3413	1	2	0	Medium
		IMPULA	306	1	4	0	Low
		MACUARO	229	2	1	0	Low
		NIPIVE	1294	1	0	0	Low
ILE							
	ILE						
	166	1 DE JUNHO	1980	1	1	0	Low
		NAPUA	5334	2	4	0	Low
		MUGULANA	4037	1	0	0	Low
		CUDURIA	274	3	13	0	Low
	MULEVALA						
		MURUA/MORRUA	1015	2	4	0	Low
		NAROPINO	946	2	0	0	Low
	SOCONE						
		MACUNO 1B1	1901	2	0	0	Low
		MUZALA	1796	4	10	0	Medium
CONTINUED	ON NEXT PAGE						

			Village	Number of	Total		Mine Impact
District	Admin Post	Village	Population	SMAs	Victims	Victims	Score
LUGELA							
LUGELA	LUCELA						
	LUGELA	DABANE	1897	2	0	0	Medium
		MUSSENGANE	573	1	4	0	Low
		CAJELO	110	2	23	0	Low
	MANHAMADI	E					
		POUPE	934	3	1	0	Low
		NAMUTALANE	1184	1	0	0	Low
		MURRAMBALA	284	5	0	0	Low
		DABADULA	206	3	3	0	Medium
		TADANE	411	1	0	0	Low
		MUCOIA TOLIUA	1323 1947	4 1	1	0 1	Medium Medium
	TACUANE	IJLIOA	1041				Mediairi
	ACCARL	MUCAMULA	1545	2	9	0	Medium
		NAMADEULA	99	1	0	0	Low
		CULIA/NABODE	552	2	4	0	Low
		LINIBUE	1873	3	2	0	Low
MAGANI	A DA COSTA	۸					
MACANO		_					
	BOJONE	MUIA PAQUELIUA	2775	1	1	0	Low
		ALTO-MUTABIDE	1373	2	0	0	Low
	MAGANJA D		1070				LOW
	III/C/III/C/I	NAMITANGUIRINE	2999	1	1	0	Low
		MUTEUA	1243	2	0	0	Low
		CARIUA	2241	3	0	0	Low
	MOCUBELA						
		MOCUBELA	1626	2	7	0	Low
		MURABIUA	Unknown	1	4	0	Low
	NANTE				_	_	
		MONEIA	1382	1	2	0	Low
MILANGE							
	MAJAUA						
		TORROMUE	698	3	4	0	Low
		MAJAUA	846	4	9	0	Low
	MILANGE						
		PONDEANE	2594	1	3	0	Low
		NANGANHIRA/M	2297	1	3	0	Low
		SOMBUA	2273	1	2	0	Medium
		CONGONO CALAVETE	4209 879	3 1	7 3	0 0	Medium
		TENGUA	679 1924	3	2	1	Low Low
	MOLUMBO						
		CHISSAUA	382	1	0	0	Low
		SEMO	1498	6	3	0	Low
	MONGUE						
		CHIMDIO	1624	1	0	0	Low
CONTINUED	ON NEXT PAGE						
CONTINUED	J. TILATIA DE						

			Village	Number of	Total		Mine Impact
District	Admin Post	Village	Population	SMAs	Victims	Victims	Score
MOCUBA	<b>\</b>						
III O O O D /	CIDADE DE N	MOCUBA					
	OIDADE DE I	RIBIA	822	2	1	0	Low
	MUGEBA	TUBIL	022		·		2011
		MUGEBA SEDE E	3322	1	1	0	Low
		MUOQUIUA	2735	2	N/A	0	Low
	NAMAJAVIR	A					
		MACHINGA	1263	2	6	0	Low
		MUCUILA	2894	1	0	0	Low
		CHIMBUA	1396	5	19	0	Low
		SINCONGO	1064	1	1	0	Low
		LIGUANGUA	1287	1 2	2	0	Low
		MACALANGE	1257	2	1	0	Low
<b>MOPEIA</b>							
	CAMPO						
		JOSINA MACHEL	253	1	2	0	Low
		LUALA	2403	1	0	0	Low
	MOPEIA						
		MARRUMA	1928	1	2	0	Low
		CHIMUARA	3457	1	31	10	High
		FARDO	455	1	0	0	Low
		CHERENE	845	3	2	0	Low
		N1ZERO	771	1	3	0	Low
MORRUN	/IBALA						
	DERRE						
		CHILO	4416	1	1	0	Low
		MAJARA	3582	1	0	0	Low
		DERRE	396	2	7	0	Low
		MECANECA	410	1	1	0	Low
	MEGAZA						
		MEGAZA	1171	3	7	3	High
		NDAMBUEDA	3334	1	0	0	Low
	MODELIME	PINDA	1214	2	0	0	Low
	MORRUMBA		1298	1	10	0	Low
		MARUNDO PITE	1298	1	3	0	Low
		1116	100		3	0	LOW
NAMACU	JRRA						
	NAMACURRA	4					
		MAULATE	2039	1	3	0	Medium
		CAPAINA	1516	1	0	0	Low
		LIASSE	864	3	8	1	Medium
		MUTAKA	2144	2	0	0	Low
		MUIUA	854	1	0	0	Low
		MUGUBIA	1953	1	1	0	Low
CONTINUE	ON NEXT PAGE						

District	Admin Post	Village	Village Population	Number of SMAs	Total Victims	Recent Victims	Mine Impact Score
NAMARR	OI						
	NAMARROI						
		MURAUANE	1265	1	2	0	Low
		MUALIA	1547	1	1	0	Low
		MAHOLO	1076	1	0	0	Low
		NATEPO	1242	1	5	0	Low
	REGONE						
		MAQUIRINGA	2708	2	3	0	Medium
		MARRONGANE	Unknown	1	0	0	Low
		NAMARUA	1055	1	7	0	Low
NICODAL	.A						
	NICODALA						
		MAGAIO	817	1	1	0	Low
		DUGUDIUA	1317	2	1	0	Low
		PORTUGAL	751	1	5	0	Low
PEBANE							
	MULELA MU	ALAMA					
		QUICHANGA	471	1	0	0	Low
		EHUCUA	487	3	2	0	Low
		PIPINE	375	1	0	0	Low
		CUTALE	821	1	1	0	Low
	PEBANE						
		MITALE	934	1	0	0	Low
		IMPACA	695	2	0	0	Low
		NAPIQUIRISSE	601	1	1	0	Low

Back to National Overview